Arno Sagawe sagawe@informatik.uni-hamburg.de Janis Bullert 9bullert@informatik.uni-hamburg.de

URL: https://dialoguemaps.informatik.uni-hamburg.de/dev

User: LGM14 Password: lgm14

## DialogueMaps: Creating Interactive Visualisations in learning and meeting contexts

In many learning or meeting contexts, participants are involved in interactive discourses to bring together their individual knowledge. The results of this discourses are often documented as textbased meeting minutes. Sometimes the results are documented as integrated visualizations. For this purpose only analog methods or proprietary software exist. This is the reason why we are developing an Open Source software. The Software DialogueMaps, that we want to present, supports the communication process within a group to get a better understanding of complex circumstances or issues by creating visualizations. DialogueMaps is based on several theoretical concepts. As an integrating medium DialogueMaps helps supporting the creation of Interactive Visualizations (aka hyper visualization) in group discussion. For a first and better understanding, DialogueMaps is partly identical to prezi. But it's more! In our presentation we describe our vision of a new emerging media called interactive visualization. Interactive Visualizations according to our understanding are inspired by the Mikropolis Modell from Arno Rolf et al. (a framework of theories, methods, and models of several disciplines in order to understand the interactions that occur between development and design of information technology on the one hand and changes in organizations and in society on the other side). More preparatory works or theoretical underpinnings are Otto Neuraths picture language ISOTYPE (and his vision of a picture based encyclopedia), David Sibbets methods for graphic facilitation (to develop a better understanding about complex circumstances or issues in group situations), and Vanaver Bushs idea of a memory extender (called Memex, which allows to navigate in complex multimedia data material along predefined associative trails; described in his article "As we may think" [9]). For more details, please read our scientific publications.

In 2011 at the University of Hamburg we initiate a new Open Source project called DialogueMaps (Fachbereich Informatik). DialogueMaps is a web-based tool to edit, archive and present Interactive Visualizations in a collaborative setting (e. g. in seminars with group working or for presentations).

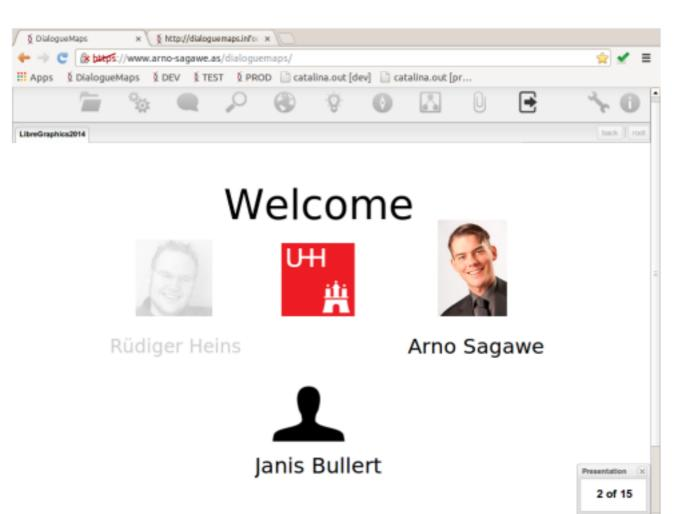
42!1!!

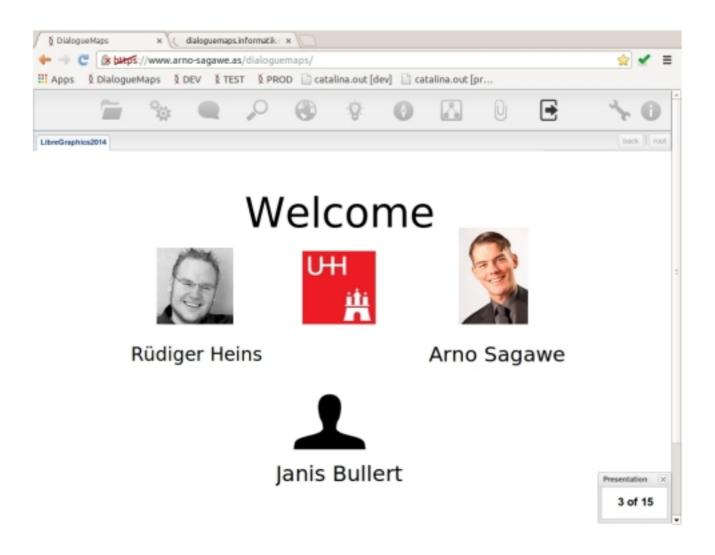


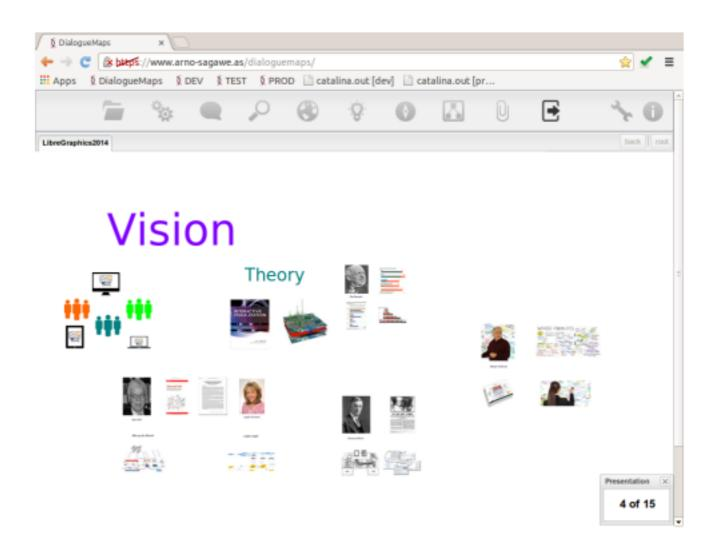


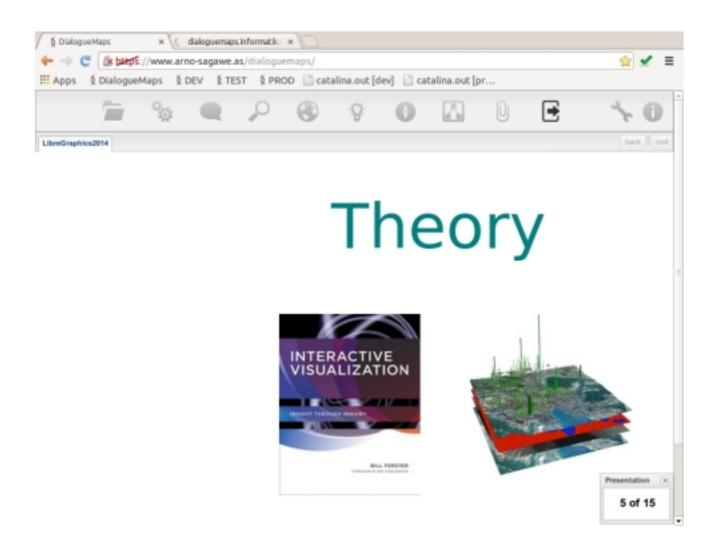








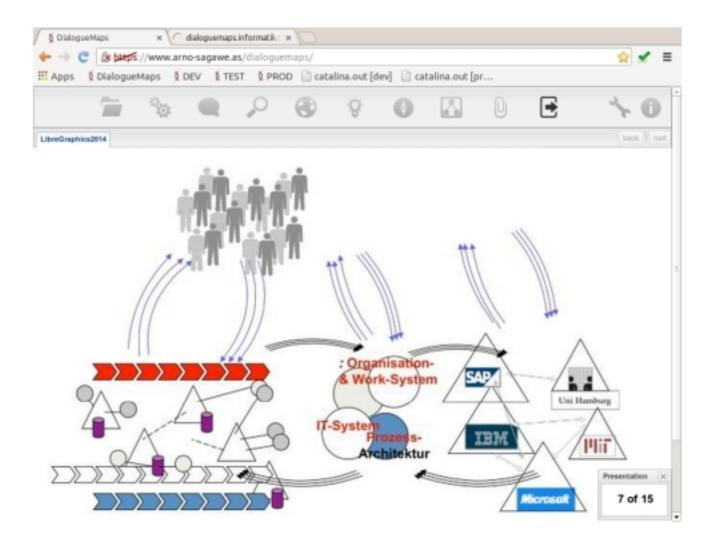




















ь

٠

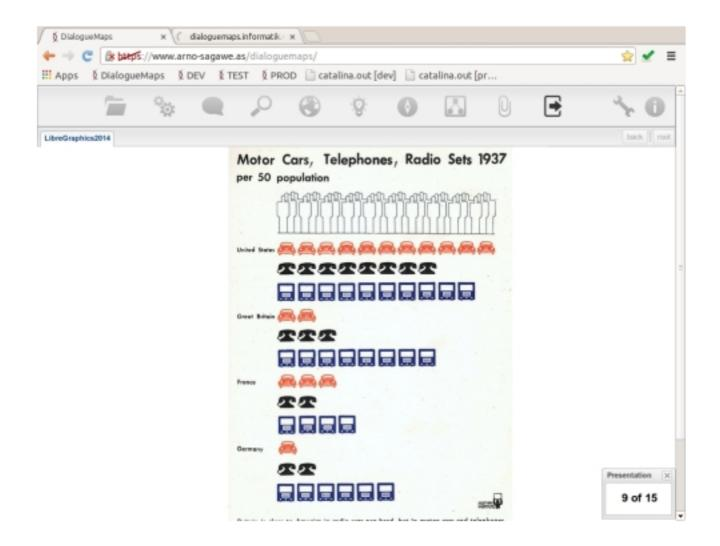
10000000000000000000000000000000000000

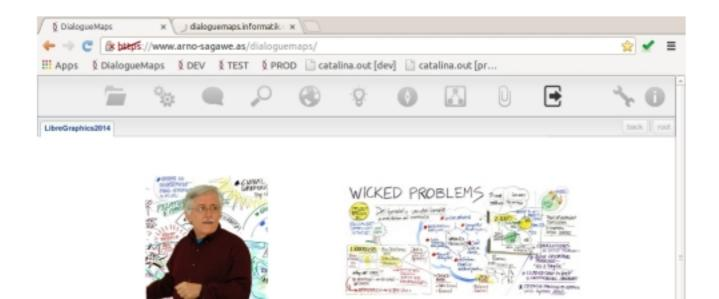
Here and Rakey Wening in England



Presentation ×
8 of 15

Ŧ





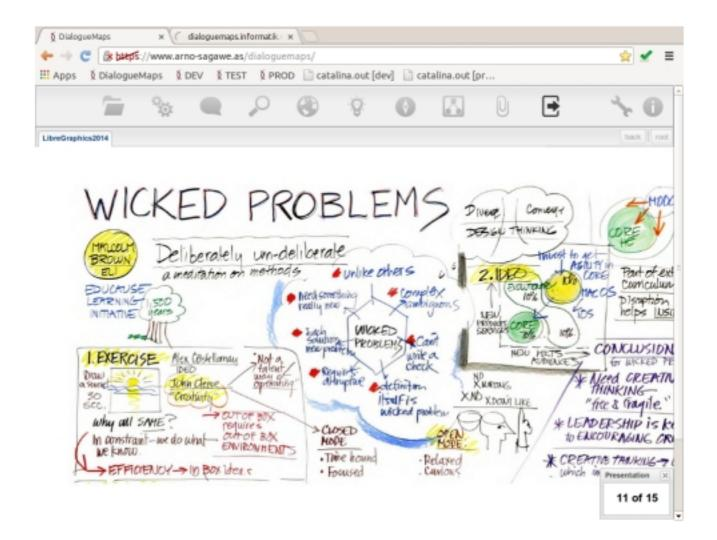
David Sibbet





Presentation ×

Ŧ







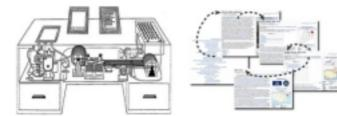
Vannevar Bush



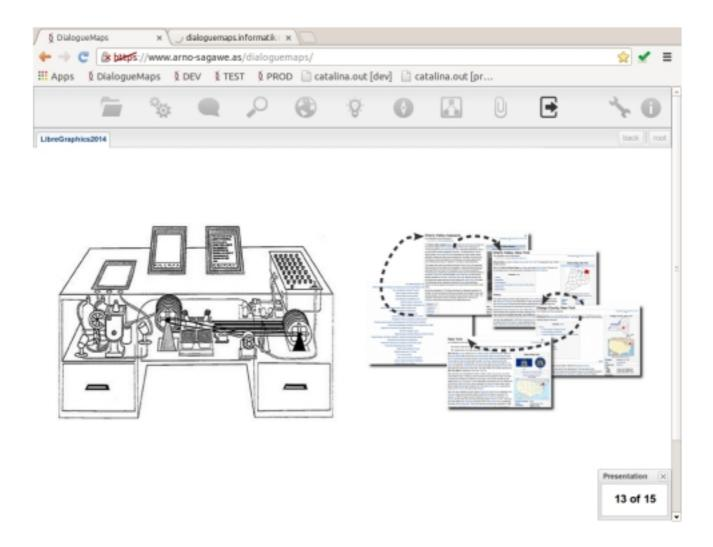
AS WE MAY THINK

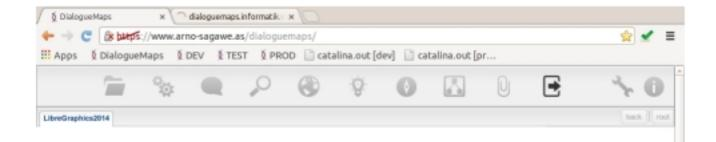
				Contarge .
		- 162		
			part of the	PL000122
2000		5.52		-

Conception of the latter of th



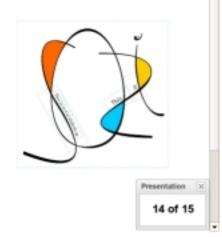


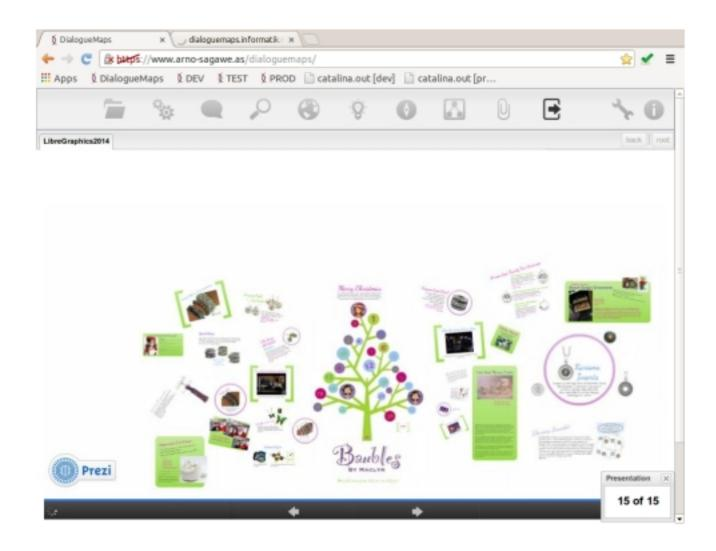


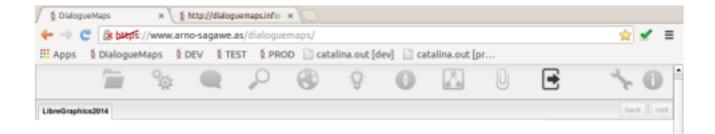


## Other software solutions



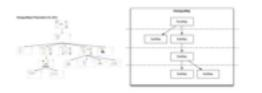






## Architecture







20

Presentation

1 of 11



÷. 1005-1-6 ÷ 1046

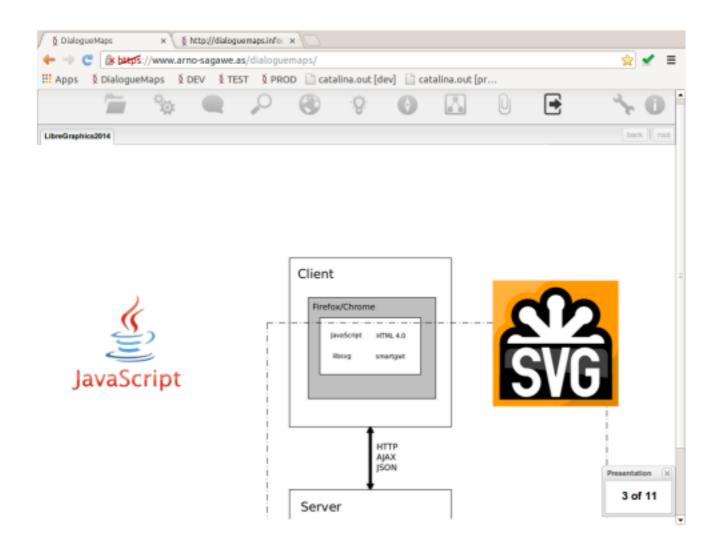
Ny 90, 51, 41

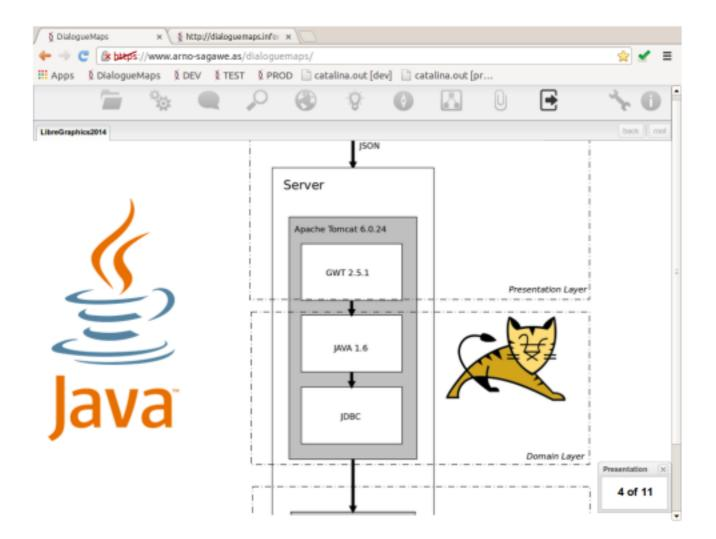
Bernate Layer

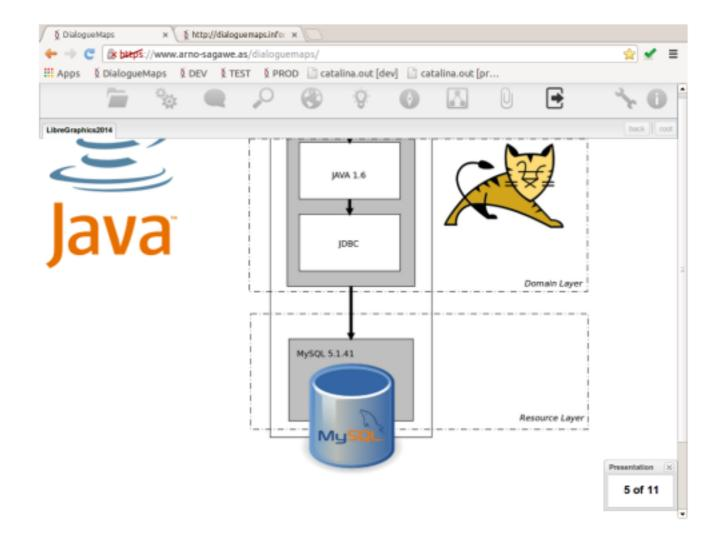
through a layer

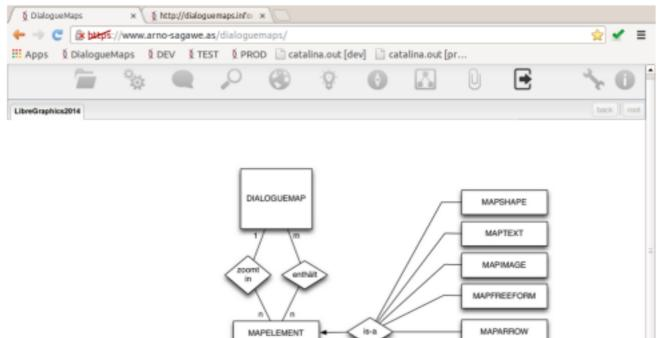
Presentation X

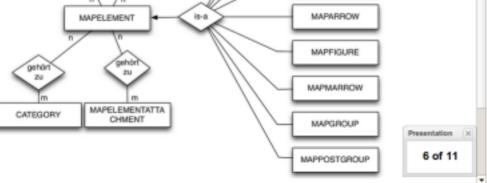
2 of 11



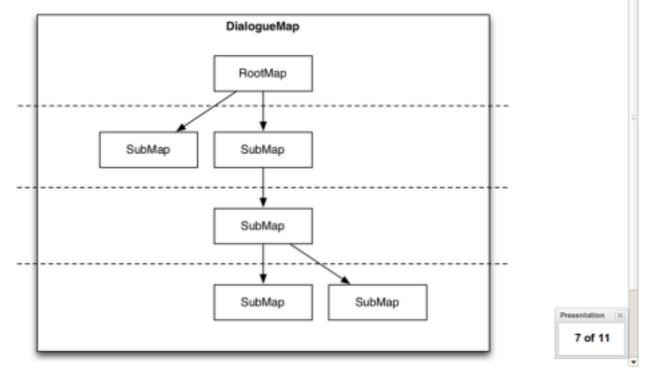


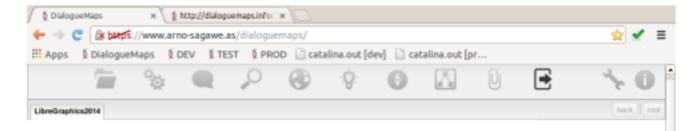


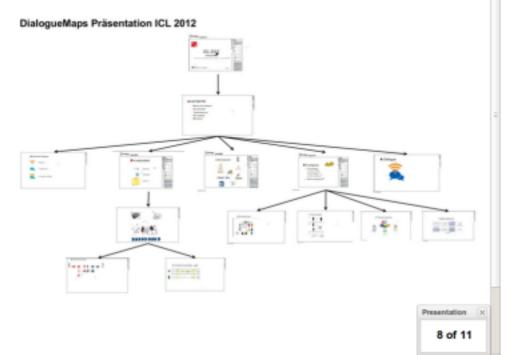


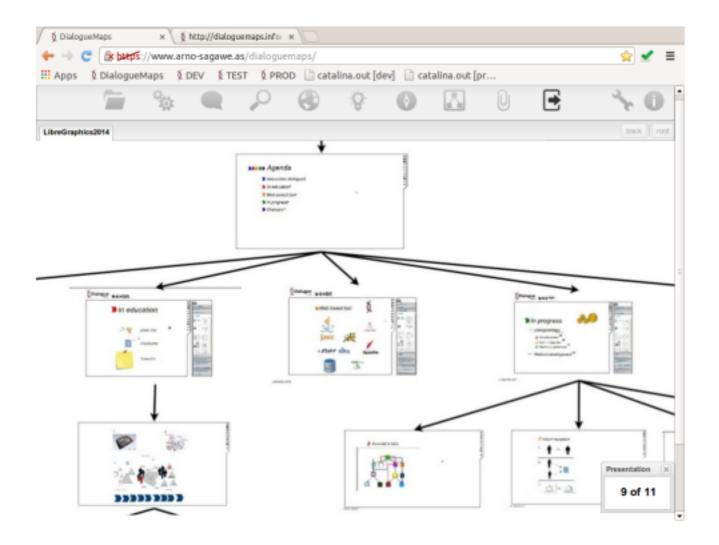









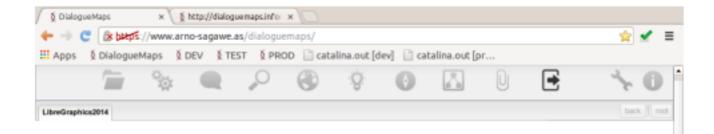














Presentation X

11 of 11